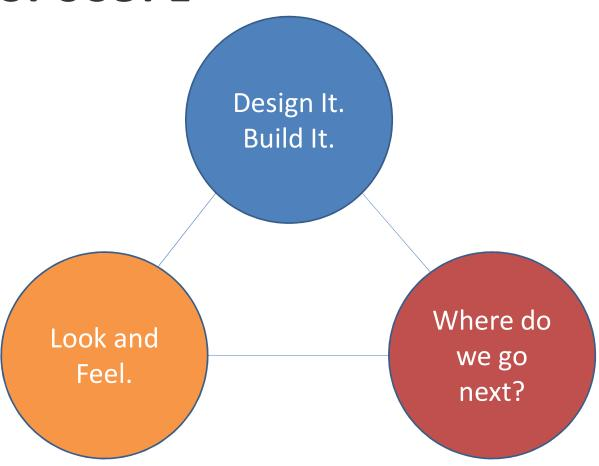


# Trail Implementation Update

THE CITY OF BONITA SPRINGS

#### **PROJECT SCOPE**



What we heard.

#### **PUBLIC VISIONING WORKSHOP**

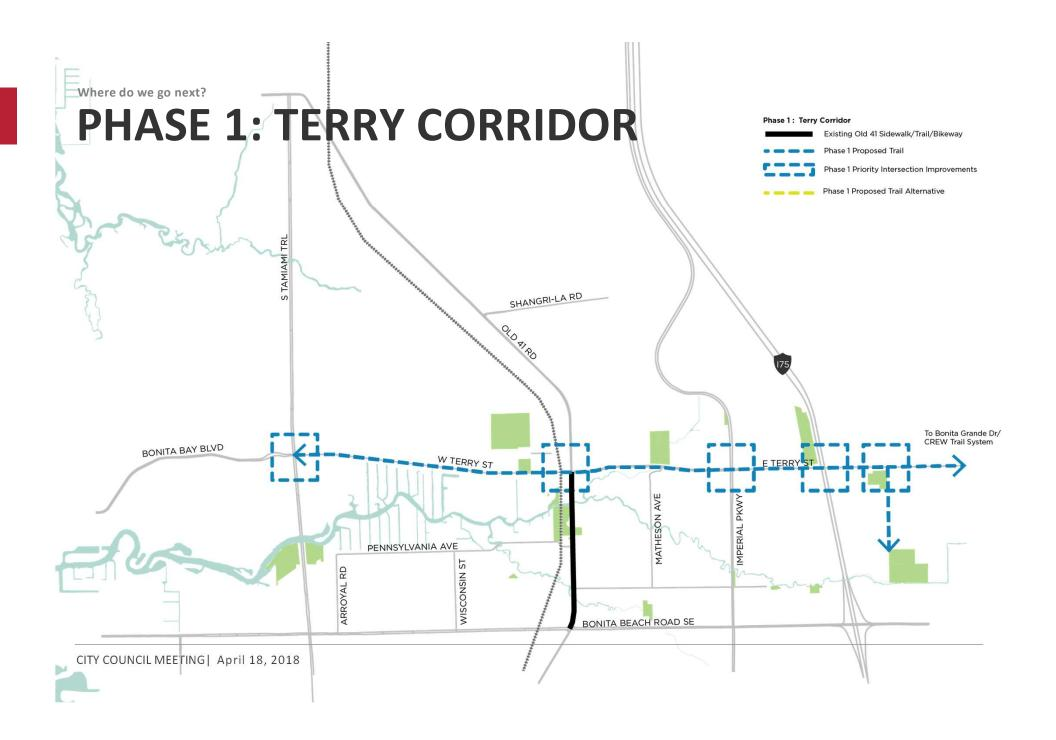


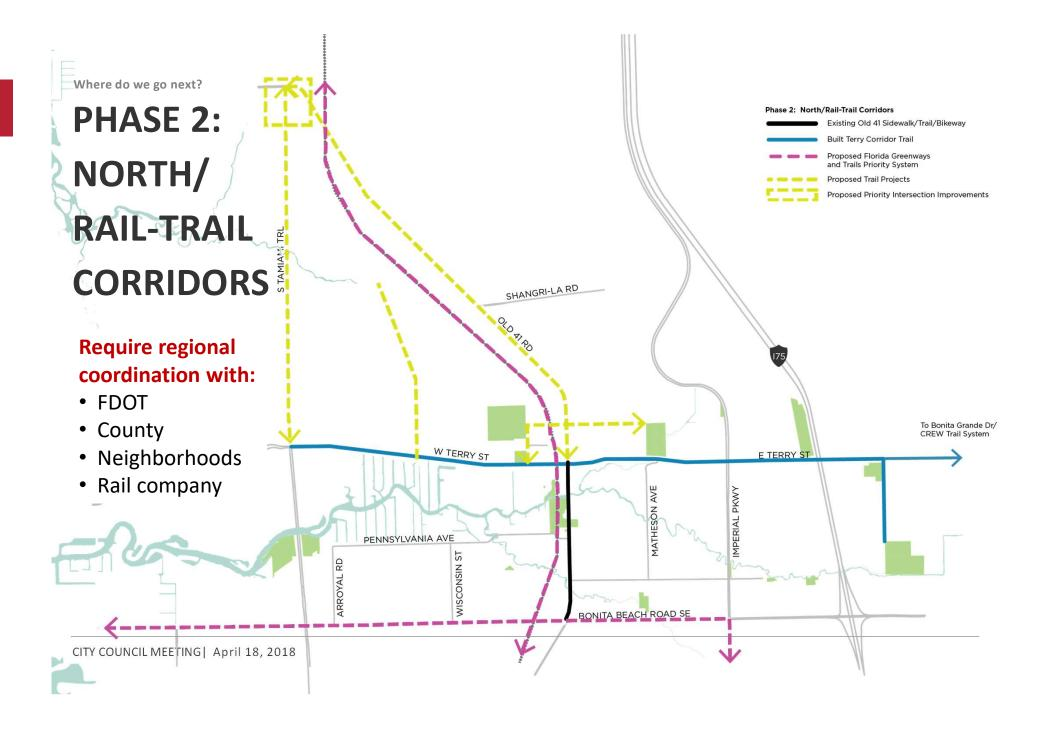
40+

attendees at Tuesday night meeting

#### **Key Themes:**

- Excitement for concept of trail and bike lanes along Terry
- Desire to connect neighborhoods along 41 to W. Terry
- Desire to improve safety along streets and at intersections







#### W. TERRY VISIONING

## Existing



#### W. TERRY VISIONING

#### Trail+Park



#### W. TERRY VISIONING

# Trail+Park +Roadway



#### W. TERRY VISIONING

### Trail+Park+Roadway



#### W. TERRY VISIONING

# Existing @ school



#### W. TERRY VISIONING

# Trail @ school



#### W. TERRY VISIONING

## Trail @ school



#### **PARK CONCEPT**



CITY COUNCIL MEETING | April 18, 2018

#### W. TERRY VISIONING

# Existing@ park site



#### W. TERRY VISIONING

# Existing@ park site



#### **COST ESTIMATES**

**Trail** 

\$2.2 million construction

+ \$1.1 million to underground utilities

Trail + Roadway

\$2.7 million construction

- + \$1.1 million to underground utilities
- + \$200K milling and resurfacing

Park

\$400k construction

#### **Next Steps**

#### **TODAY**

✓ Decide whether to just do trail or trail + bike lane



#### HIDDEN SLIDES.

What we heard.

#### **INTENDED USERS**

Top 3



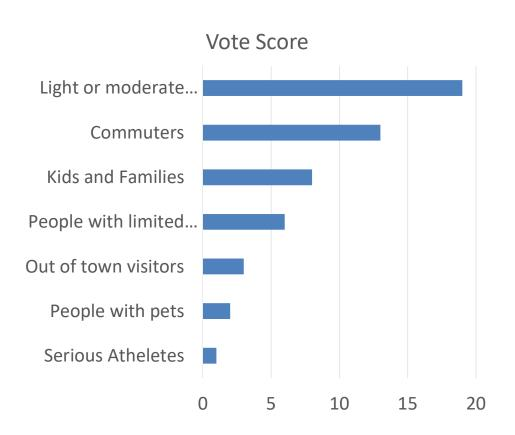
Light or Moderate Exercisers



Commuters



**Kids and Families** 



What we heard.

#### **USER EXPERIENCE**

## Top 3



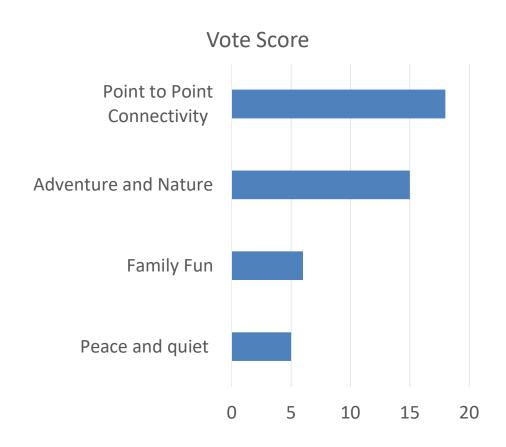
**Point to Point Connectivity** 



Adventure and Nature



Family Fun





#### LOOK AND FEEL.

WHAT WE HEARD

CHARACTER+WAYFINDING CONCEPTS

#### WHAT WE HEARD

#### Create....

✓ Unique character and user experience for trail

# Top 3: User Experience



Point to Point Connectivity



Family Fun



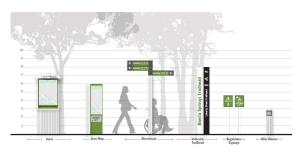
**Adventure and Nature** 


Look and Feel.

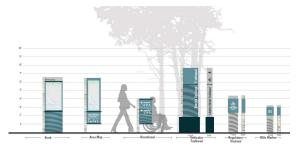
#### **CHARACTER+WAYFINDING**

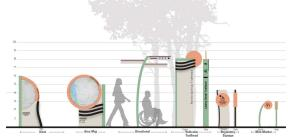
# 4 Draft Concepts

- Pedestrian-oriented
- Combination of information and wayfinding information



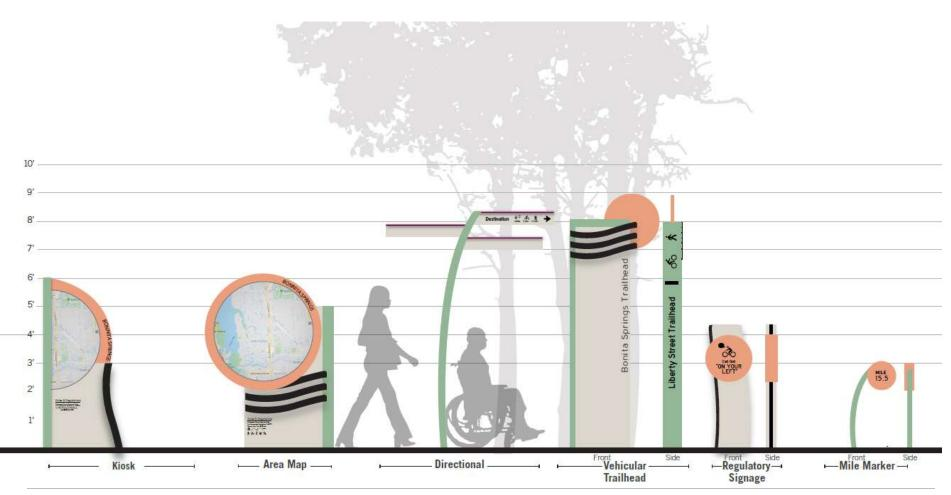






Look and Feel.

#### **CHARACTER+WAYFINDING EXAMPLE**



CITY COUNCIL MEETING | April 18, 2018

#### **PARK DESIGN ELEMENTS**



CITY COUNCIL MEETING | April 18, 2018

#### **PARK DESIGN ELEMENTS**











#### W. TERRY: SAFE CROSSINGS

Proposed Raise Crossing Location

# Raised Crossings

- Slow vehicles
- Enhance visibility of people using crosswalks
- Located near transit stops

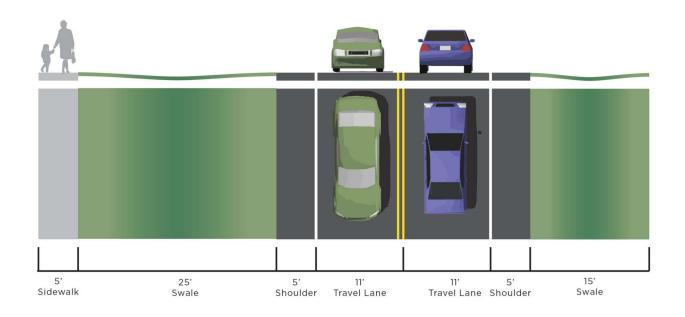






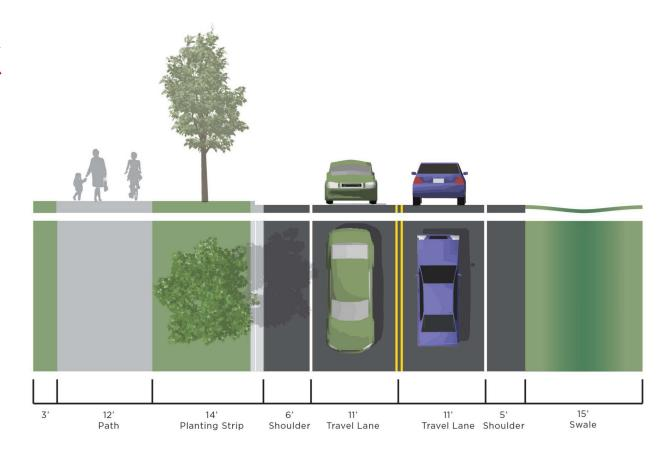
#### W. TERRY CROSS SECTION @ HARBOR DRIVE

### Existing



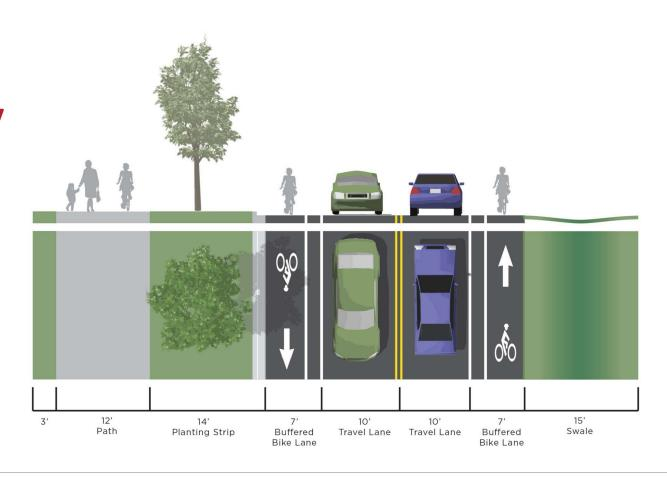
#### W. TERRY CROSS SECTION @ HARBOR DRIVE

#### Trail+Park



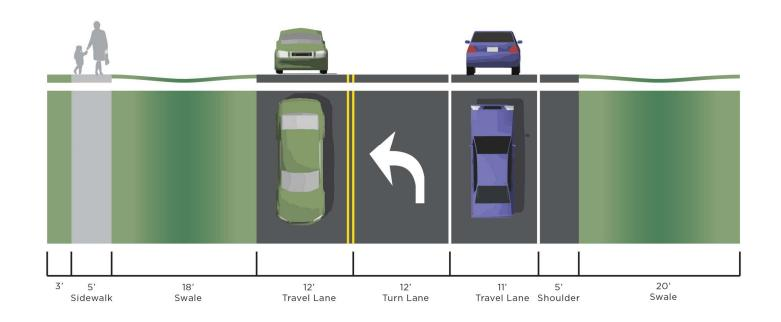
#### W. TERRY CROSS SECTION @ HARBOR DRIVE

Trail+Park + Roadway



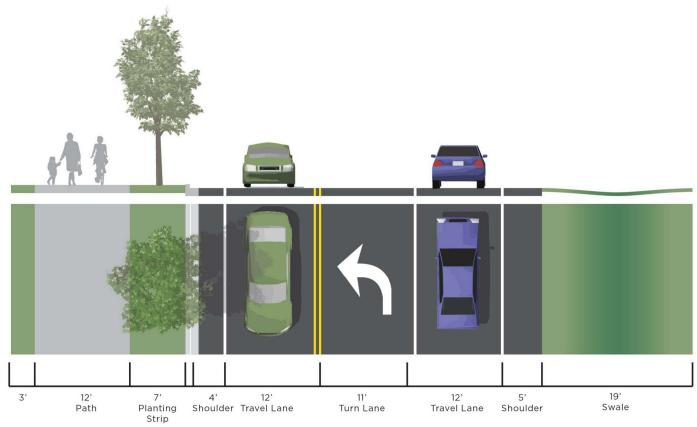
#### W. TERRY CROSS SECTION @ BAREFOOT LANE

### Existing

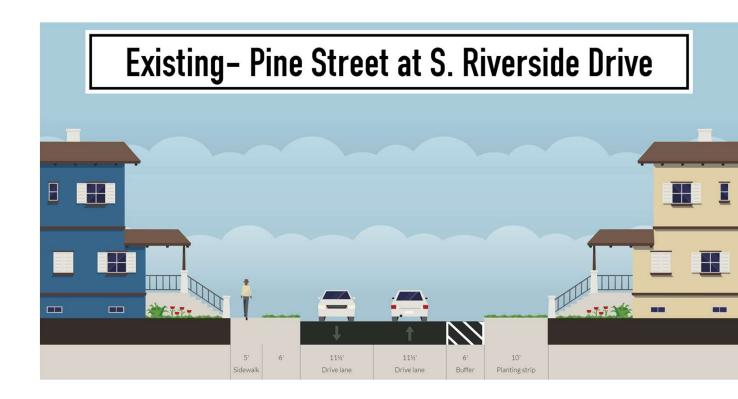


#### W. TERRY CROSS SECTION @ BAREFOOT LANE





#### W. TERRY CROSS SECTION - Pine to Roundabout



#### W. TERRY CROSS SECTION - Pine to Roundabout



#### WHAT WE HEARD: PARK DESIGN

#### Create....

- ✓ Safe park
- ✓ Neighborhood amenity

#### Plus other elements....

- ✓ Preserve utility vehicle access
- ✓ Potential as future trail head

#### Provide....

- ✓ Universal access
- ✓ Shade
- ✓ Place to rest
- ✓ Play elements

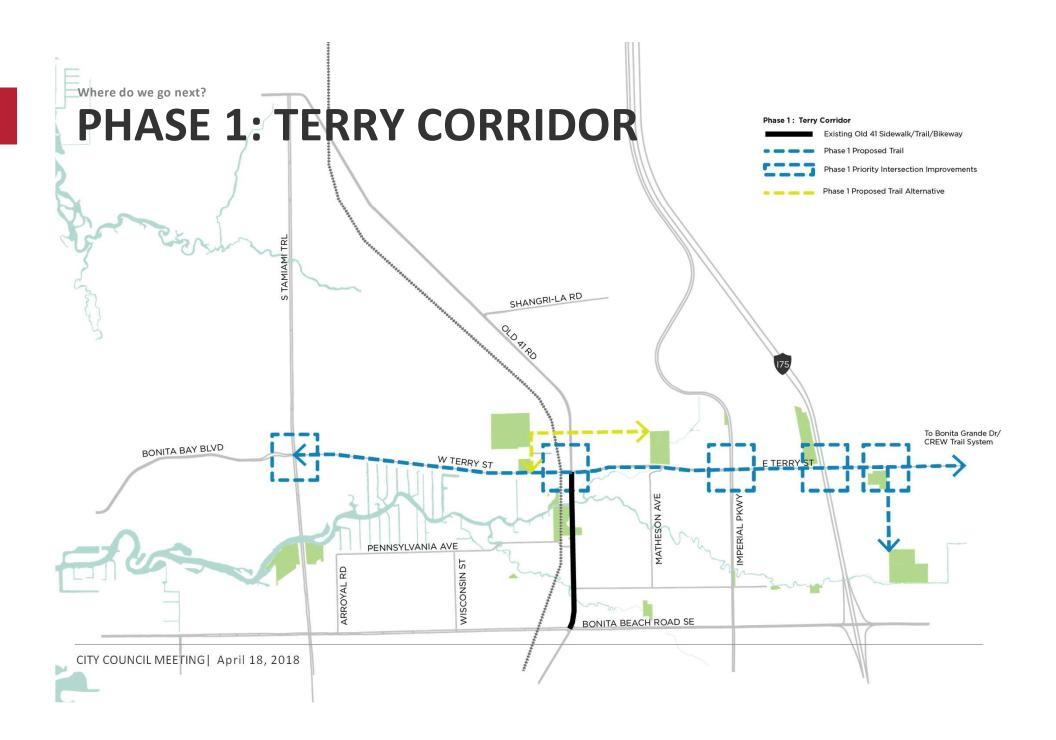
### WHAT WE HEARD

#### Create....

- ✓ Safe streets and intersections
- ✓ Safe crossings and intersections
- ✓ Dedicated space for all users
- ✓ Comfortable space for all users
- ✓ Appropriate vehicle speeds

### Connect people to....

- ✓ Neighborhoods
- ✓ Parks
- ✓ Schools
- ✓ Downtown



### PHASE 1: TERRY CORRIDOR TRAIL ALTERNATIVE



### **Recommended Alignment: Option B**

- ✓ Provides most direct network connection between neighborhoods and parks
- ✓ Direct route along Pauling Lane and Bonita Drive to Pine Ave

#### **Key Element Needed for Implementation**

- ✓ Crossing @ railroad
- ✓ Requires negotiation with railroad company
- ✓ City currently working with City of Estero and national non-profit to discuss purchase of rail line for a trail

Design It. Build It.

## W. TERRY VISIONING

## Existing




## W. TERRY VISIONING

## Trail+Park



## W. TERRY VISIONING

# Trail+Park +Roadway



## W. TERRY VISIONING





## **PROJECT REVIEW**

PROJECT SCOPE
WORKSHOP SCHEDULE



### WHAT WE HEARD.

PUBLIC MEETING
INTENDED AUDIENCE
USER EXPERIENCE



### WHERE DO WE GO NEXT?

WHAT WE HEARD

**PHASE 1: TERRY CORRIDOR** 

PHASE 2: NORTH/RAIL-TRAIL CORRIDORS



## DESIGN IT. BUILD IT.

W. TERRY STREET TRAIL

W. TERRY STREET ALIKAT PARK



## **NEXT STEPS.**