

Trail Visioning Workshop

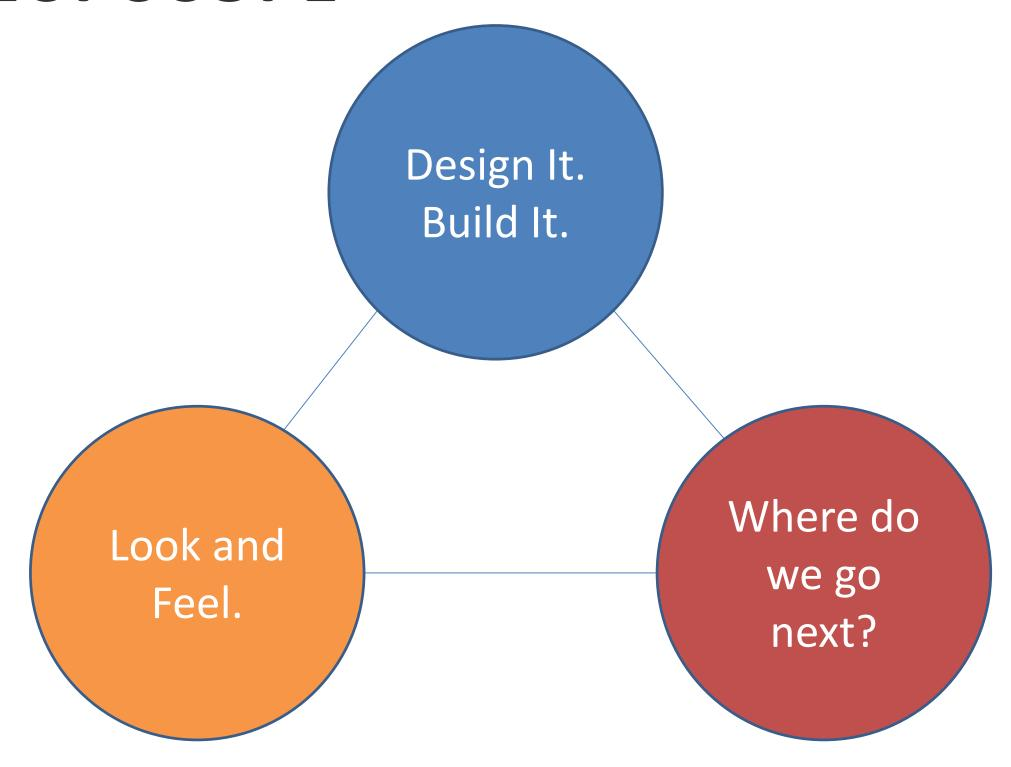
THE CITY OF BONITA SPRINGS



PROJECT REVIEW

PROJECT SCOPE
WORKSHOP SCHEDULE

PROJECT SCOPE



WORKSHOP SCHEDULE

	Tuesday	Wednesday	Thursday	
8:00 a.m.	Staff Kickoff Meeting	Team Recap	Team Recap	8:00 a.m.
9:00 a.m.		Team Design Activities	DESIGN	9:00 a.m.
10:00 a.m.	Studio Setup / Team Briefing			10:00 a.m.
11:00 a.m.				11:00 a.m.
12:00 p.m.	Lunch	Lunch	Lunch - Next steps discusion with team/staff	12:00 p.m.
1:00 p.m.	Field Work/Initial Design Activities/Preparation for Public Visioning Meeting	DESIGN	Prep for Final Presentation (studio closed)	1:00 p.m.
2:00 p.m.				2:00 p.m.
3:00 p.m.				3:00 p.m.
4:00 p.m.	Set-up for visioning meeting			4:00 p.m.
5:00 p.m.	Public Visioning Meeting	Pin-Up	Presentation of Work-In- Progress	00 p.m.
6:00 p.m.				6 00 p.m.
7:00 p.m.	Dinner	Dinner		7 <mark>00 p.m.</mark>
			Diffici	

Studio open	
Studio closed	
Public participation	



WHAT WE HEARD.

PUBLIC MEETING
INTENDED AUDIENCE
USER EXPERIENCE

PUBLIC VISIONING WORKSHOP



40+

attendees at Tuesday night meeting

Key Themes:

- Excitement for concept of trail and bike lanes along Terry
- Desire to connect neighborhoods along 41 to W. Terry
- Desire to improve safety along streets and at intersections

INTENDED USERS

Top 3



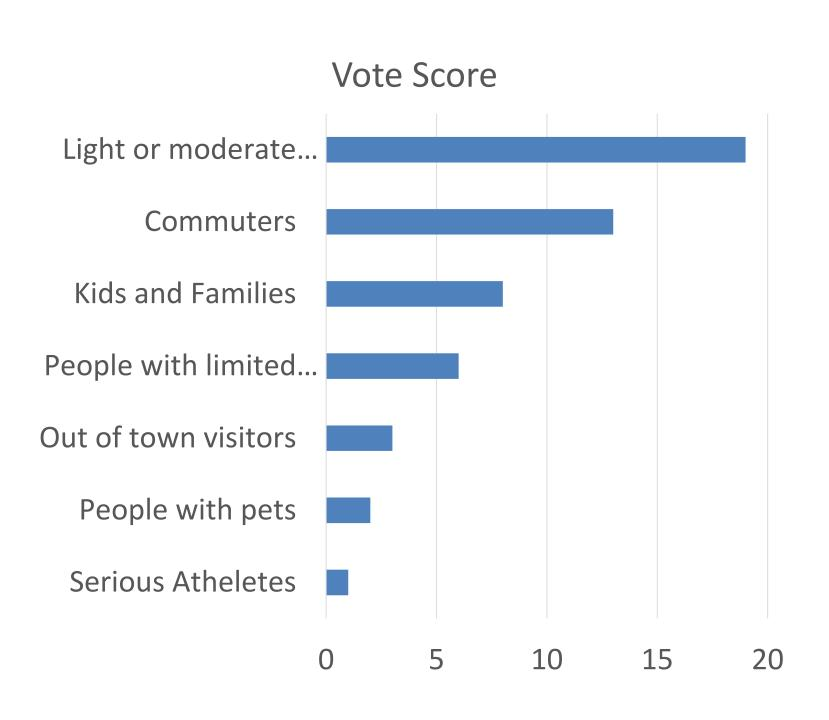
Light or Moderate Exercisers



Commuters



Kids and Families



USER EXPERIENCE

Top 3



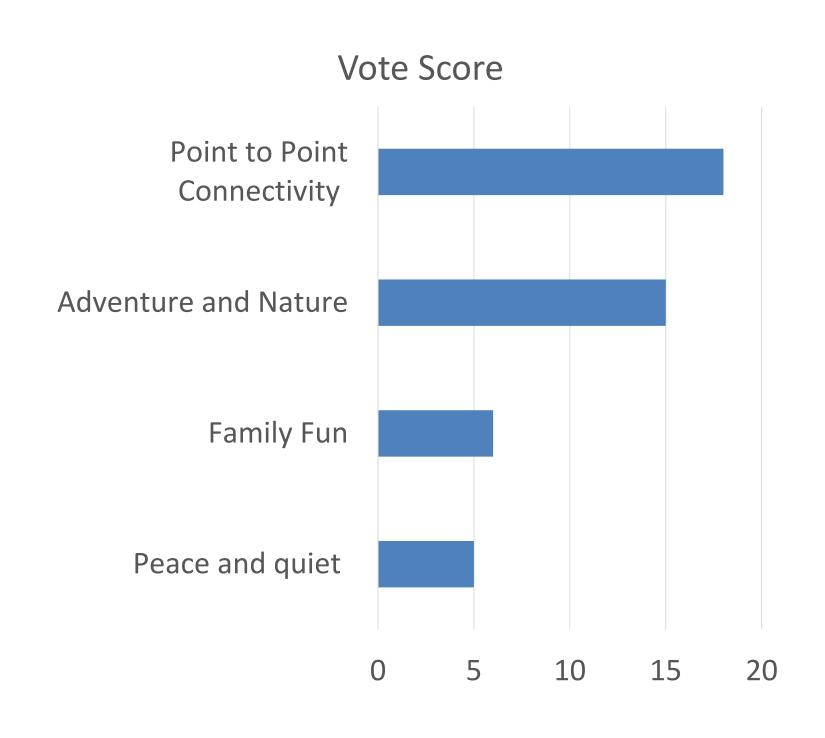
Point to Point Connectivity



Adventure and Nature



Family Fun



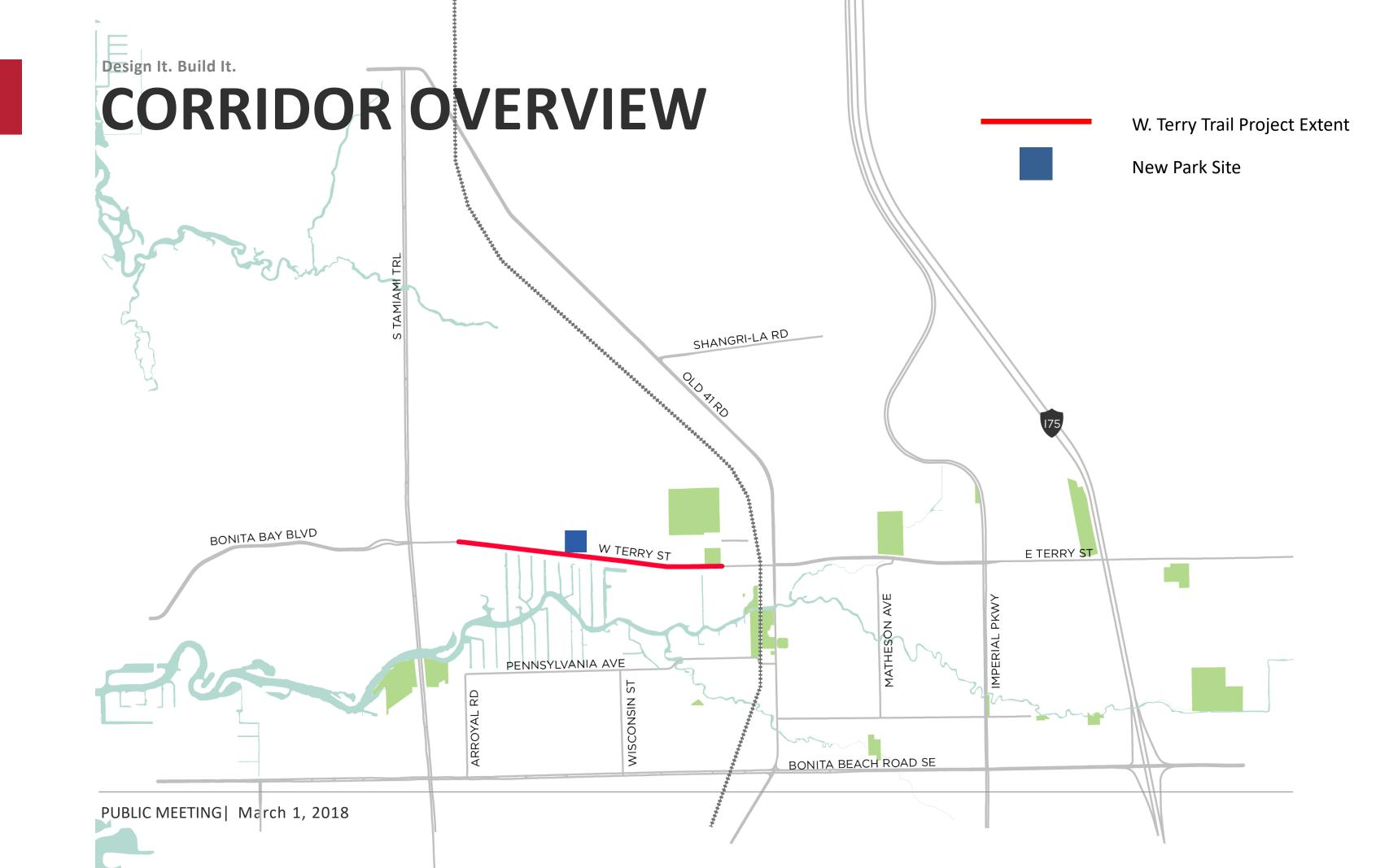


DESIGN IT. BUILD IT.

WHAT WE HEARD

W. TERRY STREET TRAIL

W. TERRY STREET ALIKAT PARK



WHAT WE HEARD: W. TERRY DESIGN

Create....

- ✓ Safe streets and intersections
- ✓ Safe crossings and intersections
- ✓ Dedicated space for all users
- ✓ Comfortable space for all users
- ✓ Appropriate vehicle speeds

Connect people to....

- ✓ Neighborhoods
- ✓ Parks
- ✓ Schools
- ✓ Downtown

Existing

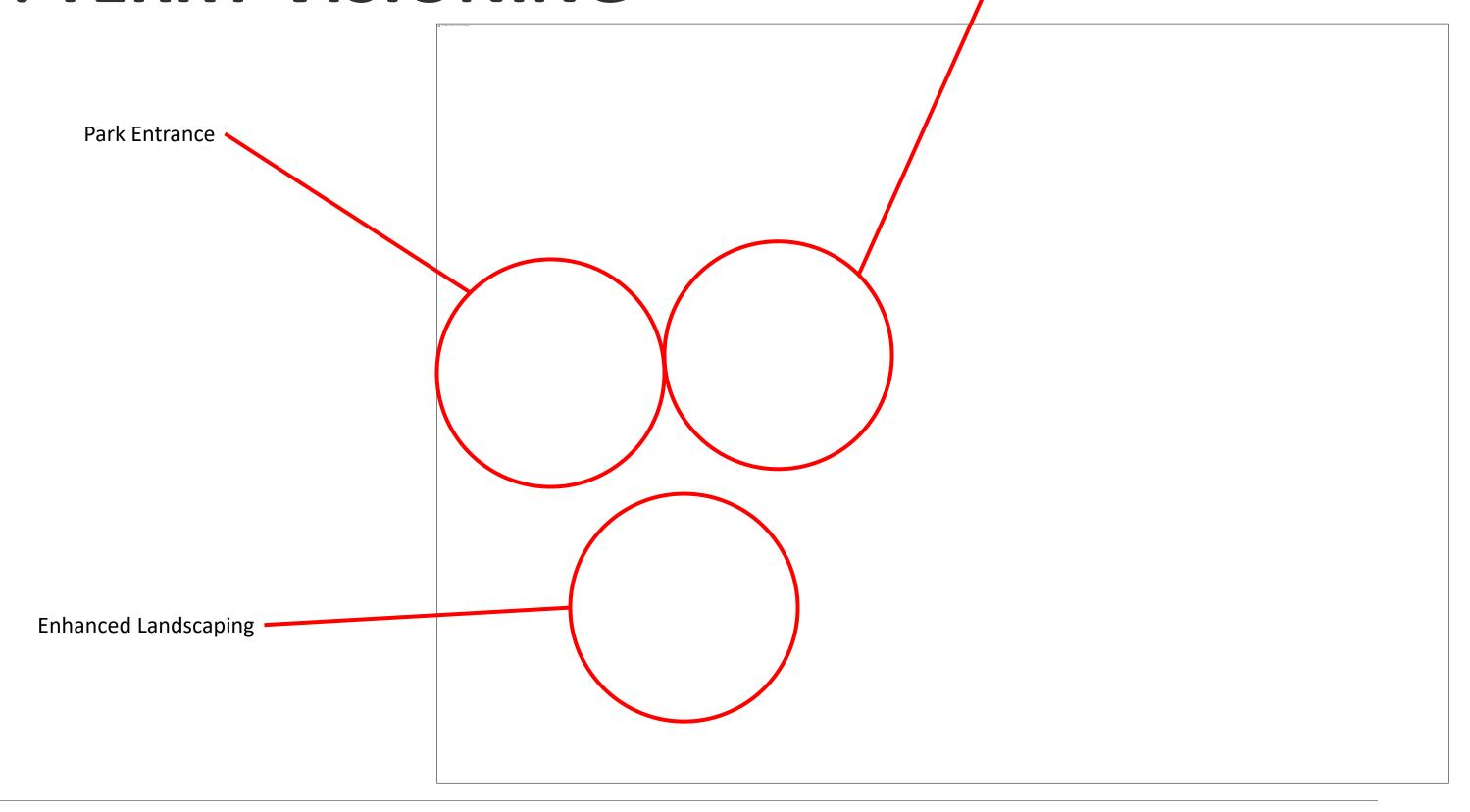


Trail+Park




Trail+Park +Roadway





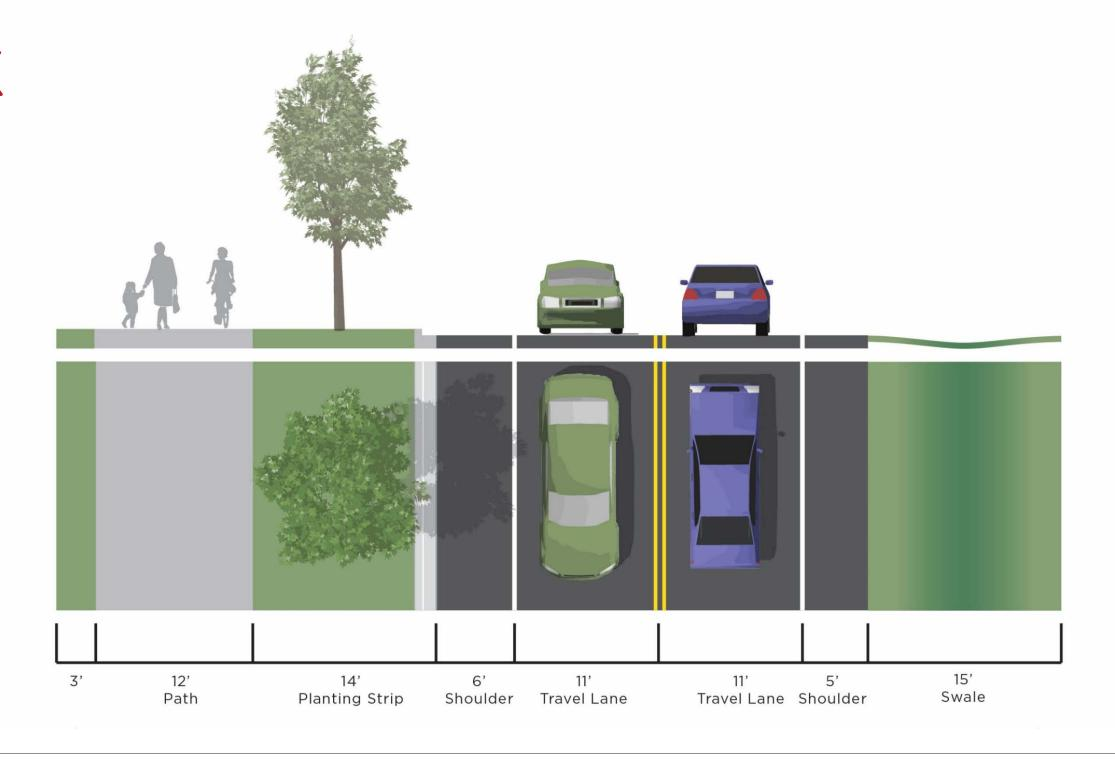
W. TERRY CROSS SECTION @ HARBOR DRIVE

Existing



W. TERRY CROSS SECTION @ HARBOR DRIVE

Trail+Park



W. TERRY CROSS SECTION @ HARBOR DRIVE

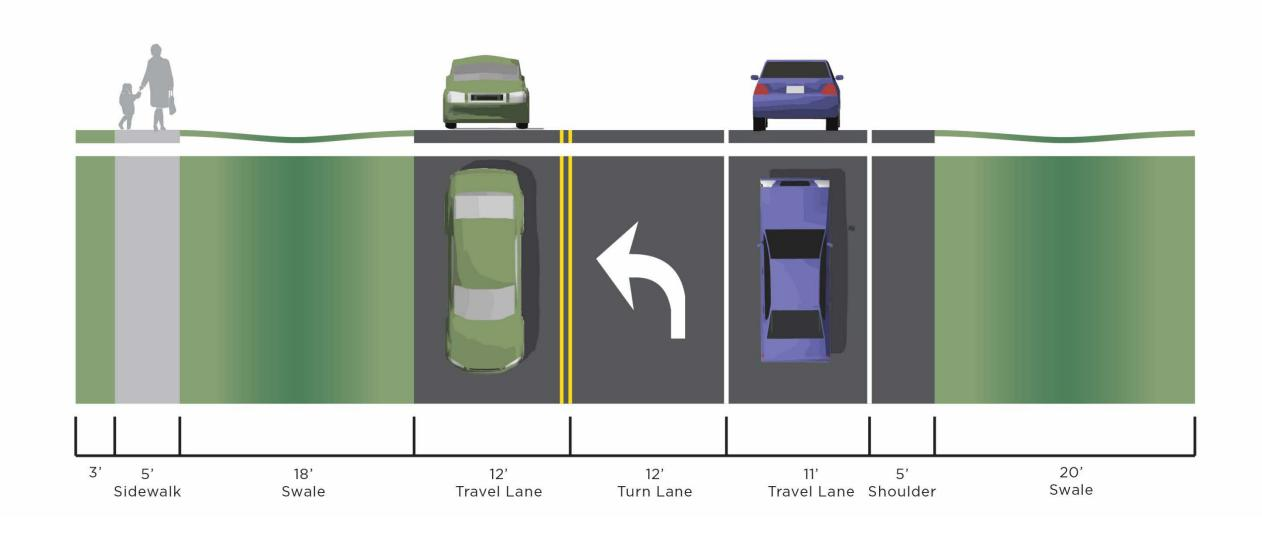
Bike Lane

Bike Lane

Trail+Park + Roadway 12' 3' 15' 14' 10' 10' Path Planting Strip Buffered Travel Lane Travel Lane Buffered Swale

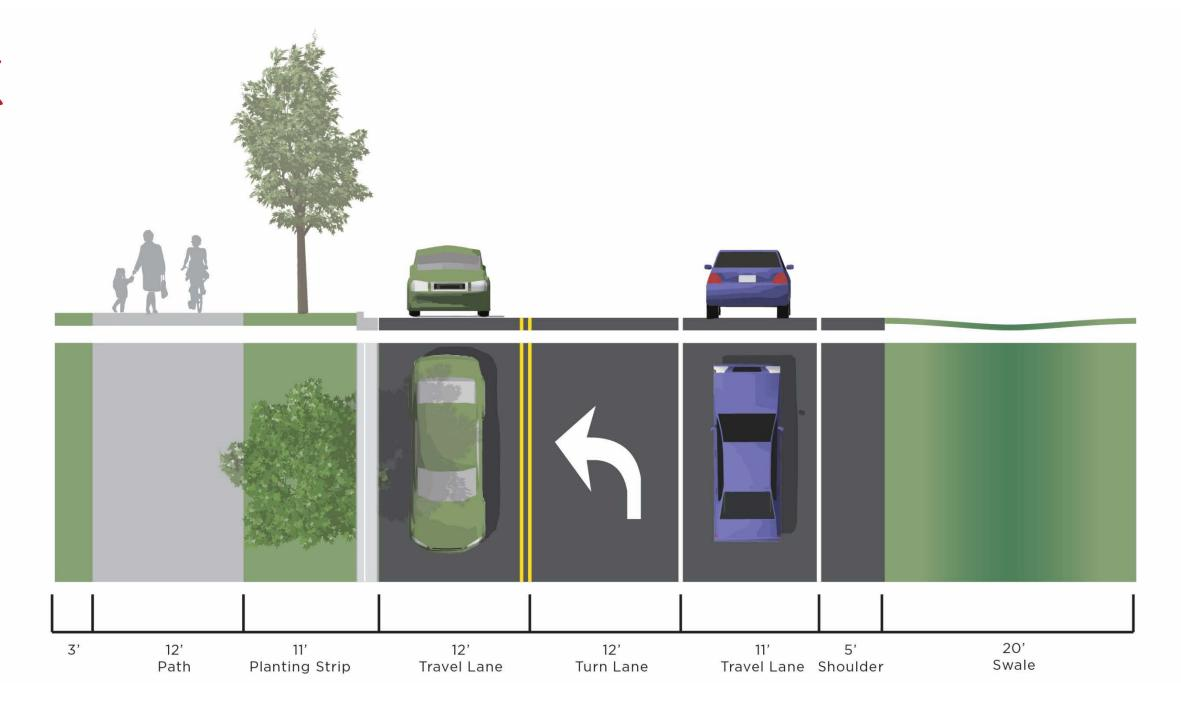
W. TERRY CROSS SECTION @ BAREFOOT LANE

Existing



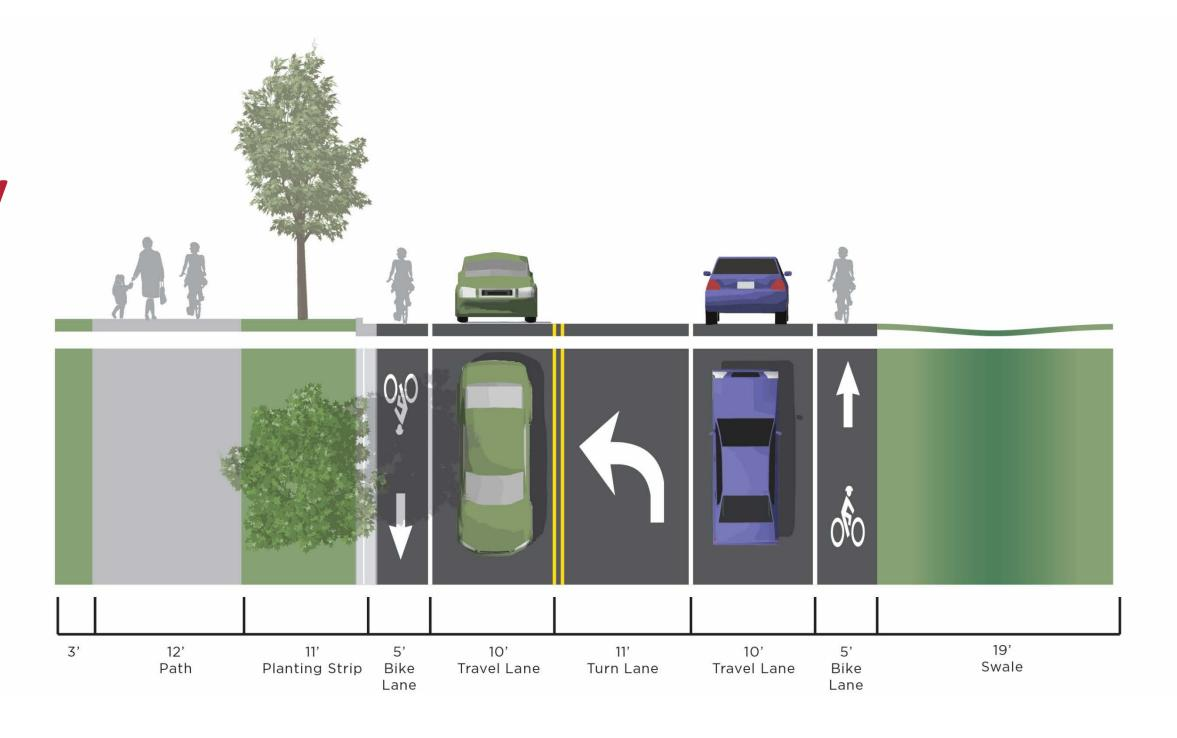
W. TERRY CROSS SECTION @ BAREFOOT LANE

Trail+Park



W. TERRY CROSS SECTION @ BAREFOOT LANE

Trail+Park +Roadway

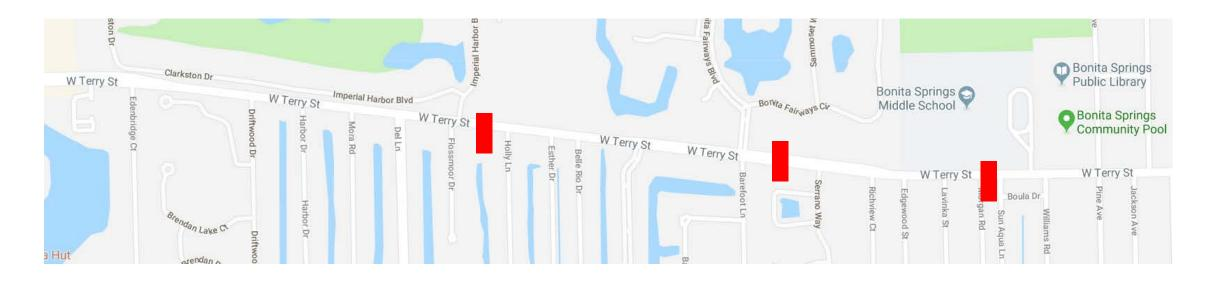


W. TERRY: SAFE CROSSINGS

Proposed Raise Crossing Location

Raised Crossings

- Slow vehicles
- Enhance visibility of people using crosswalks
- Located near transit stops







WHAT WE HEARD: PARK DESIGN

Create....

- ✓ Safe park
- ✓ Neighborhood amenity

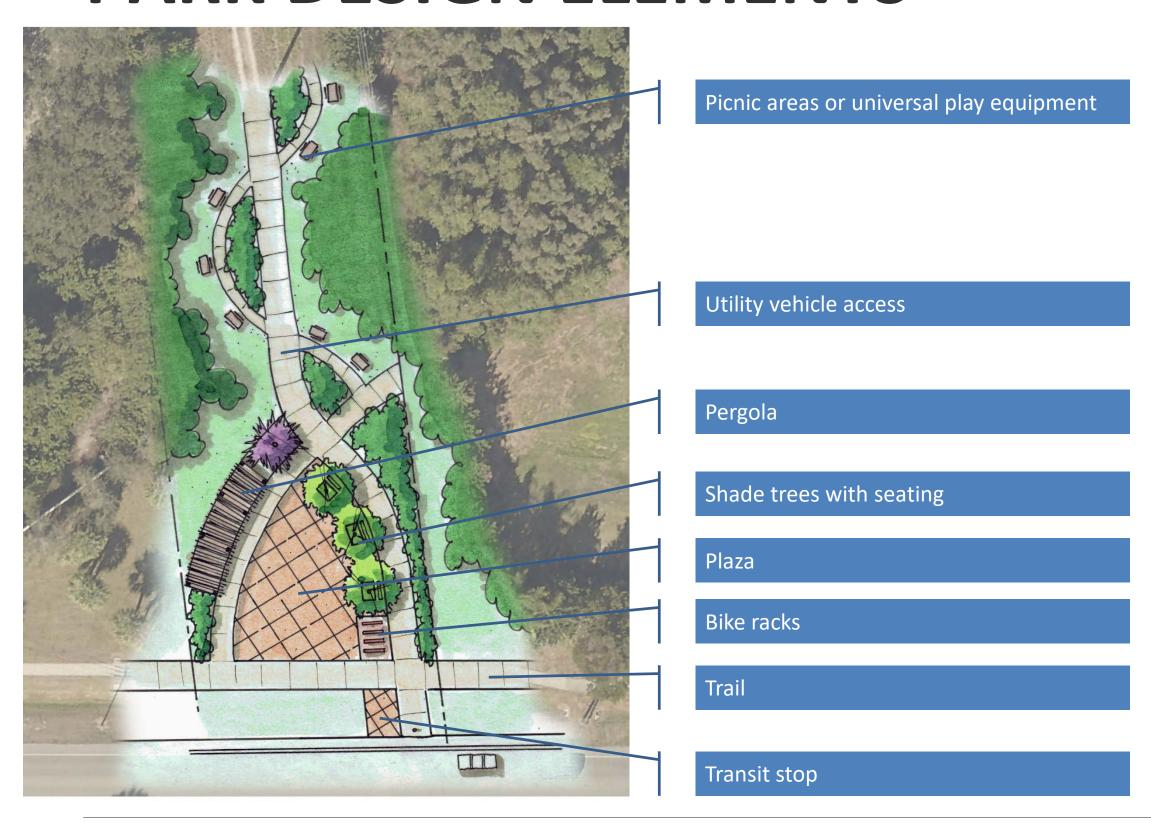
Plus other elements....

- ✓ Preserve utility vehicle access
- ✓ Potential as future trail head

Provide....

- ✓ Universal access
- ✓ Shade
- ✓ Place to rest
- ✓ Play elements

PARK DESIGN ELEMENTS



PARK DESIGN ELEMENTS











LOOK AND FEEL.

WHAT WE HEARD
CHARACTER+WAYFINDING CONCEPTS

WHAT WE HEARD

Create....

✓ Unique character and user experience for trail

Top 3: User Experience



Point to Point Connectivity



Family Fun

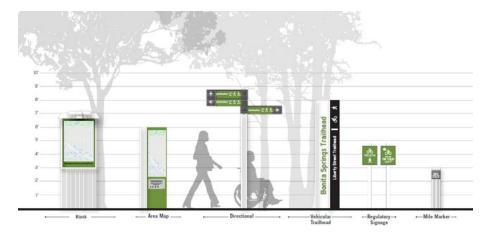



Adventure and Nature

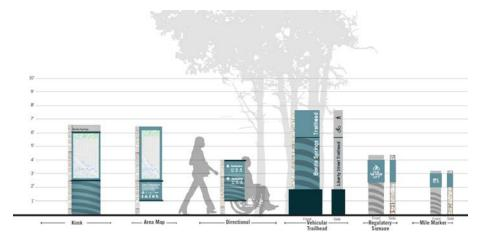
CHARACTER+WAYFINDING

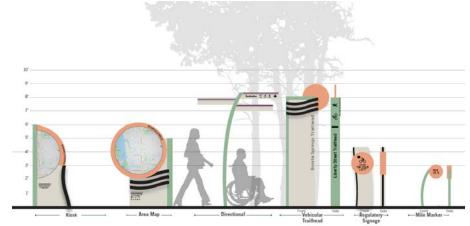
4 Draft Concepts

- Pedestrian-oriented
- Combination of information and wayfinding information

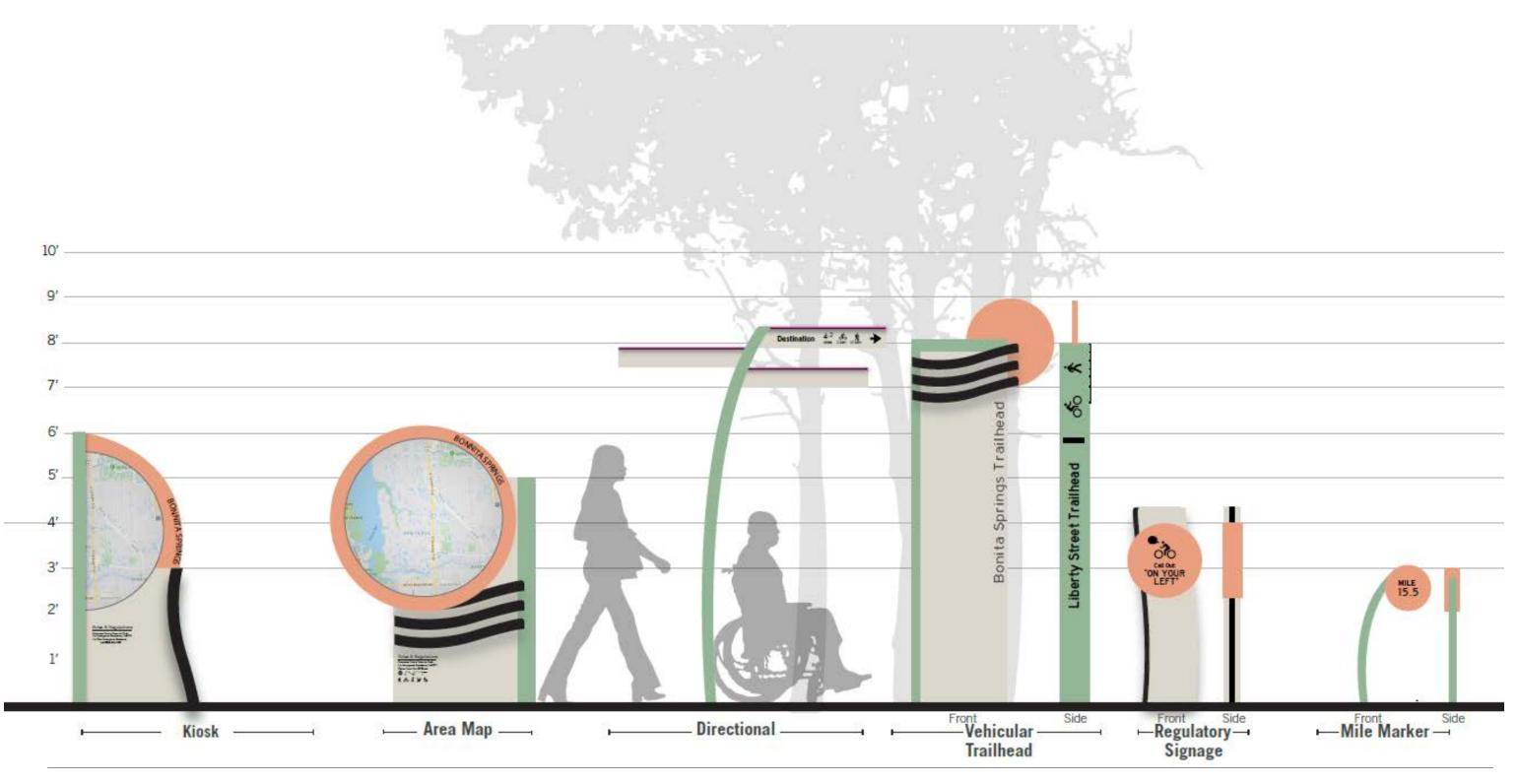








CHARACTER+WAYFINDING EXAMPLE





WHERE DO WE GO NEXT?

WHAT WE HEARD

PHASE 1: TERRY CORRIDOR

PHASE 2: NORTH/RAIL-TRAIL CORRIDORS

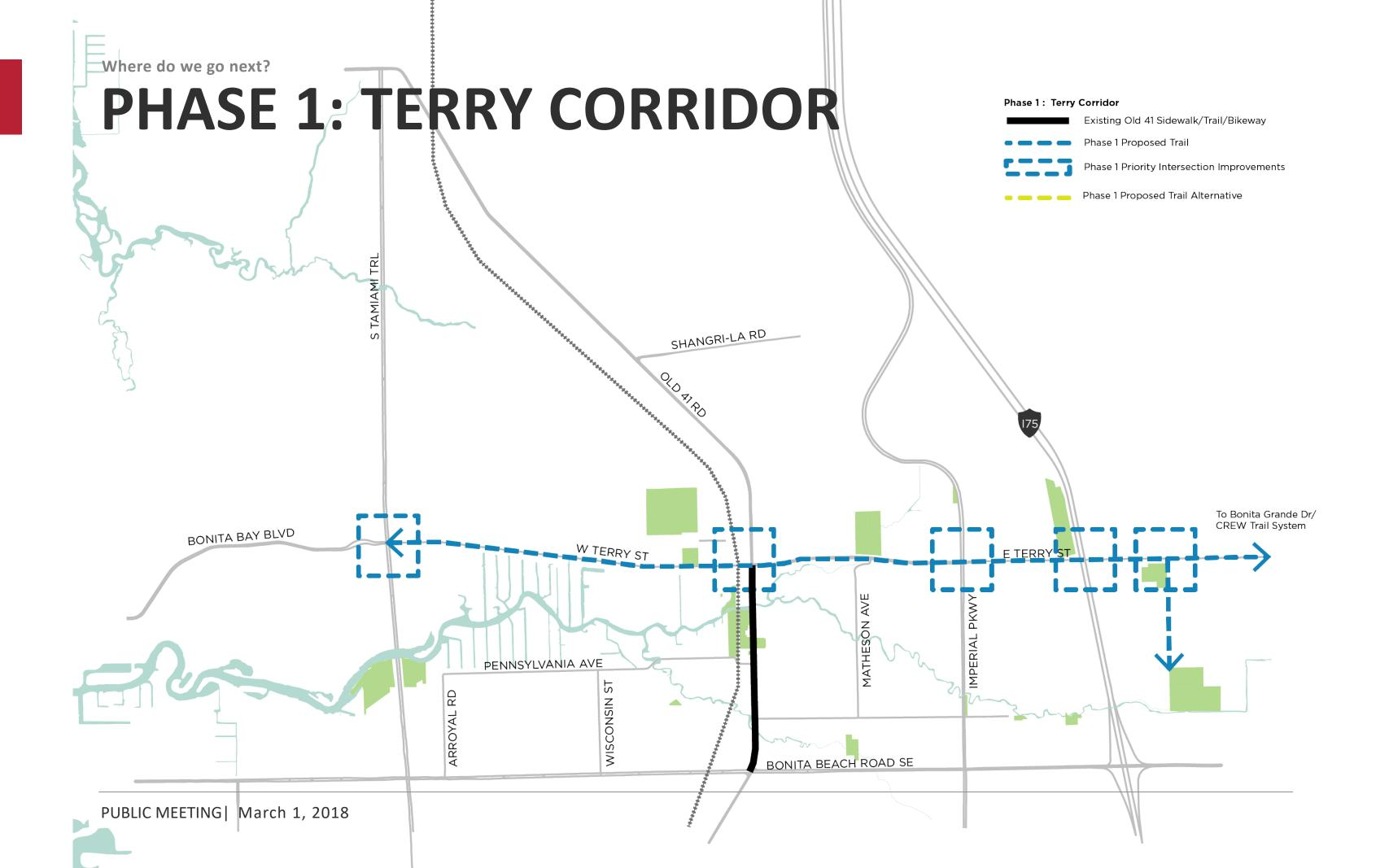
WHAT WE HEARD

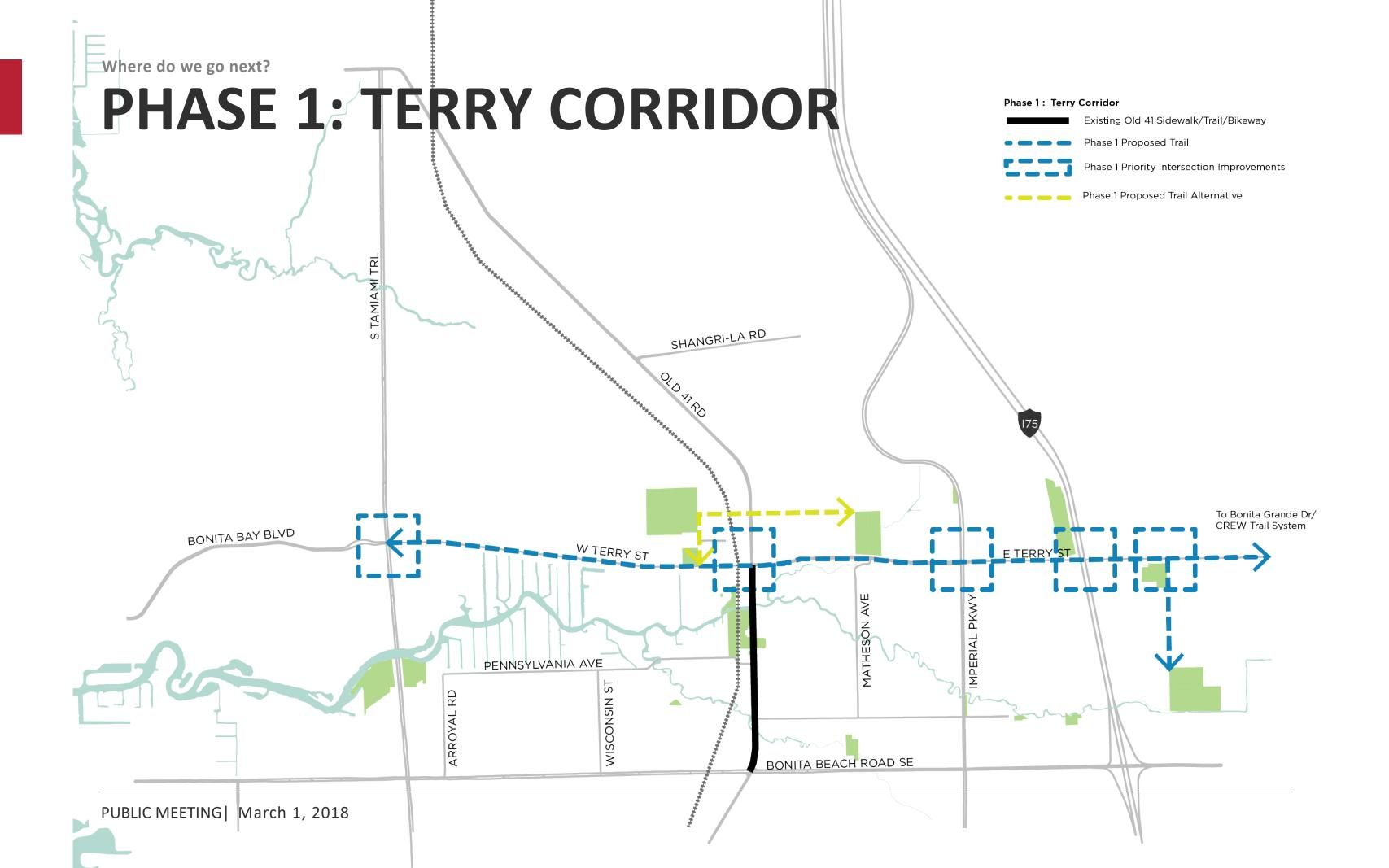
Create....

- ✓ Safe streets and intersections
- ✓ Safe crossings and intersections
- ✓ Dedicated space for all users
- ✓ Comfortable space for all users
- ✓ Appropriate vehicle speeds

Connect people to....

- ✓ Neighborhoods
- ✓ Parks
- ✓ Schools
- ✓ Downtown





PHASE 1: TERRY CORRIDOR TRAIL ALTERNATIVE

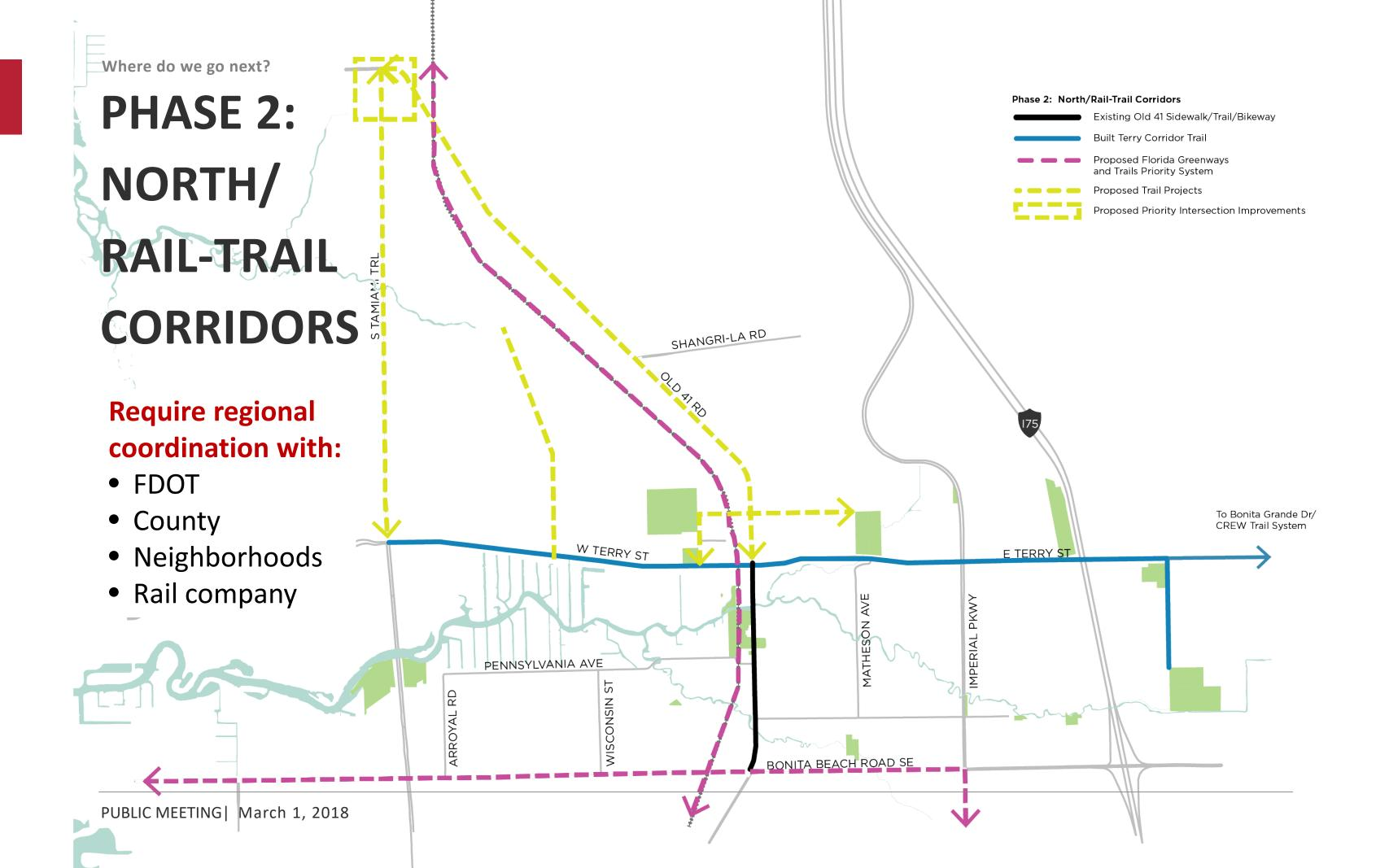


Recommended Alignment: Option B

- ✓ Provides most direct network connection between neighborhoods and parks
- ✓ Direct route along Pauling Lane and Bonita Drive to Pine Ave

Key Element Needed for Implementation

- ✓ Crossing @ railroad
- ✓ Requires negotiation with railroad company
- ✓ City currently working with City of Estero and national non-profit to discuss purchase of rail line for a trail





NEXT STEPS.

AFTER TODAY

✓ Refine concepts based on your feedback

✓ Present detailed design to City Council on April 18